






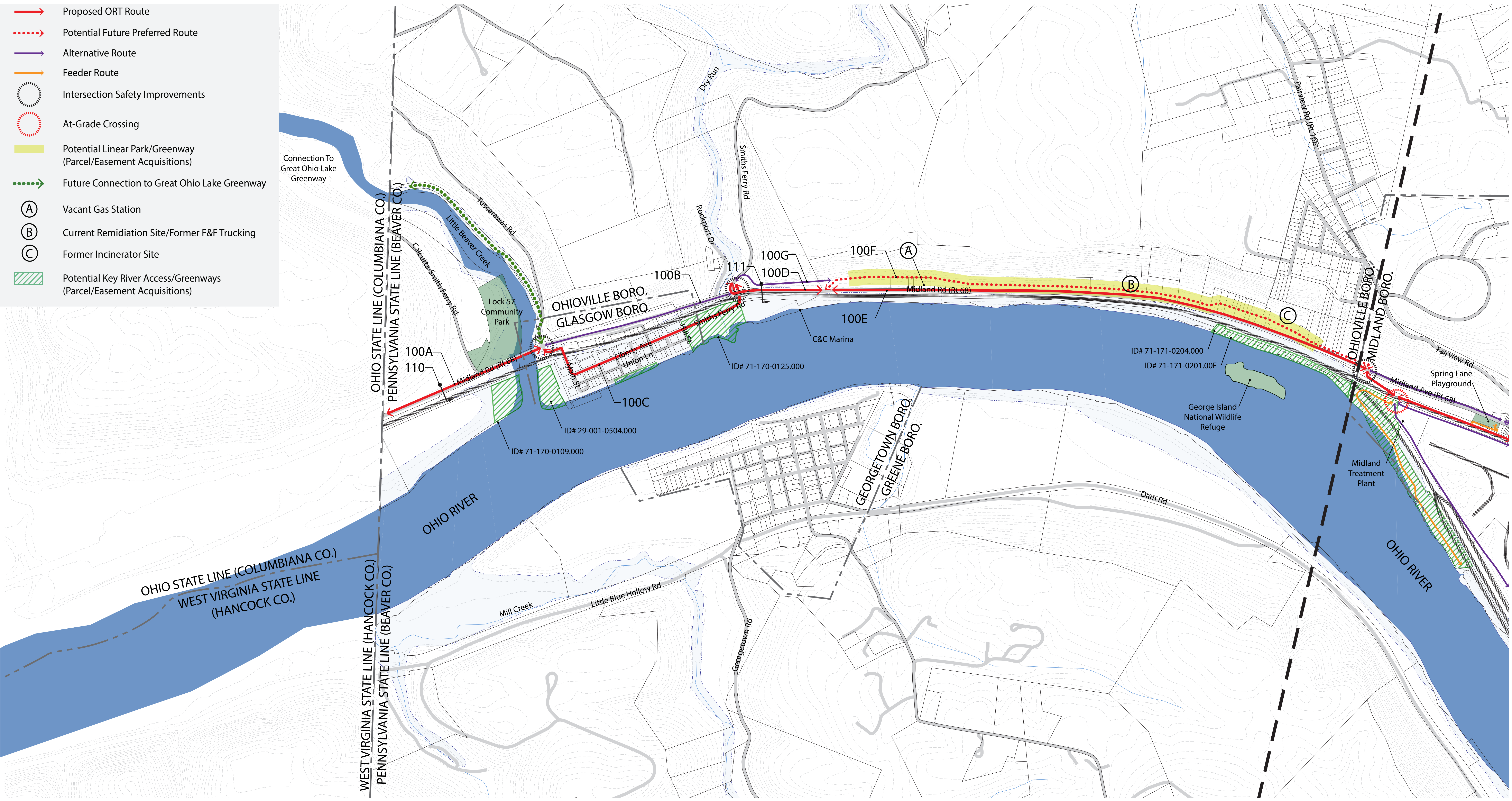


Glasgow Borough – Ohioville Borough - 100

Legend

- Proposed ORT Route
- ⋯→ Potential Future Preferred Route
- Alternative Route
- Feeder Route
-  Intersection Safety Improvements
-  At-Grade Crossing
-  Potential Linear Park/Greenway (Parcel/Easement Acquisitions)
- ⋯→ Future Connection to Great Ohio Lake Greenway
-  Vacant Gas Station
-  Current Remediation Site/Former F&F Trucking
-  Former Incinerator Site
-  Potential Key River Access/Greenways (Parcel/Easement Acquisitions)



SCALE: Not to Scale NORTH